

TUESDAY 31 OCTOBER 2023 AT 7.30 PM CONFERENCE ROOM 1 - THE FORUM

The Councillors listed below are requested to attend the above meeting, on the day and at the time and place stated, to consider the business set out in this agenda.

Membership

Councillor Williams Councillor Anderson Councillor Stevens (Chair) Councillor Pringle Councillor Hannell Councillor Taylor

For further information, please contact Corporate & Democratic Support on 01442 228209 or email <u>member.support@dacorum.gov.uk</u>.

AGENDA

1. MINUTES

No minutes to be agreed.

2. APOLOGIES FOR ABSENCE

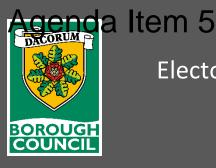
To receive any apologies for absence.

3. DECLARATIONS OF INTEREST

To receive any declarations of interest.

4. PUBLIC PARTICIPATION

- 5. **REVISED PARLIAMENTARY BOUNDARIES** (Pages 2 7)
- 6. POLLING DISTRICT & POLLING PLACE REVIEW (Pages 8 14)
- 7. POLLING PLACE ORDER (Pages 15 25)
- 8. ELECTORAL REVIEW (PRESENTATION)



Electoral Review Committee



Report for:	Electoral Review Committee
Title of report:	Revised Parliamentary Boundaries
Date:	31 October 2023
Report on behalf of:	Councillor Symington, Portfolio Holder for Corporate & Commercial Services
Part:	1
If Part II, reason:	n/a
Appendices:	Appendix A: summary of Parliamentary constituencies which Dacorum falls within.
Background papers:	n/a
Glossary of	
acronyms and any	
other abbreviations	
used in this report:	

Report Author / Responsible Officer

Mark Brookes, Assistant Director (Legal & Democratic Services)

Michelle Anderson, Electoral Services Manager

 \bowtie

Mark.brookes@dacorum.gov.uk / 01442 228236 (ext. 2236)

Michelle.anderson@dacorum.gov.uk / 01442 2282230 (ext. 2230)

Corporate Priorities	Building strong and vibrant communities	
	Ensuring efficient, effective and modern service delivery	
Wards affected	All of Dacorum	
Purpose of the report:	1.To note the outcome of the Parliamentary boundary Review	
Recommendation (s) to the decision maker (s):	1. To note the outcome of the Parliamentary boundary Review	
Period for post policy/project review:	n/a Page 2	

1 Introduction/Background:

The Boundary Commission for England (BCE) has undertaken a review of parliamentary constituency boundaries. The Commission has published its final recommendations and Orders for the new parliamentary constituency boundaries will be made by 1 November 2023.

Once the Orders for new parliamentary constituencies have been made, the new boundaries will be used for the next general election.

If a parliamentary by election is called in the meantime, it would be run on existing boundaries.

The review process was heavily informed by public consultation. The BCE developed and published initial proposals for constituencies across England. Representations from the public about these proposals were then taken in writing and at public hearings in each region of England across two rounds of consultation. In light of all the views expressed about these initial proposals, the BCE then conducted a further round of written consultation on the revised proposals.

The BCE made a formal final report to the Speaker of the House of Commons in July 2023, recommending any changes that it believed were appropriate to the distribution, size, shape, name or designation of constituencies in England.

2 Changes being implemented

One of the large areas for change in Hertfordshire is in the south-western part of the county. The existing north– south configuration of the constituency runs from Tring, through Berkhamsted, to Rickmansworth. Instead a new constituency named Harpenden and Berkhamsted, will have an east–west configuration from Tring, through Berkhamsted, to Harpenden. The constituency also includes the two Borough of Dacorum wards of Watling and Ashridge.

The transfer of the Borough of Dacorum wards of Watling and Ashridge to the proposed Harpenden and Berkhamsted constituency from the existing Hemel Hempstead constituency means that, to bring the Hemel Hempstead constituency within the permitted electorate range, now includes the ward of Bovingdon, Flaunden and Chipperfield, currently in the existing South West Hertfordshire constituency.

The Hemel Hempstead constituency will no longer include the Kings Langley ward, which is now included in the amended Three Rivers constituency. While this leaves the Kings Langley ward as the only Borough of Dacorum ward in a constituency otherwise wholly coterminous with Three Rivers district (known as an orphan ward¹⁰), it is necessary in order to bring the constituency within the electorate range, and unites the village of Kings Langley, including the train station, in the same constituency.

Updated constituency lists are shown at Appendix A

3 Acting Returning Officer Designations

The Acting Returning Officer designations for the new constituencies (which Dacorum fall within), which will be created later this year are as follows:

For the proposed new UK parliamentary constituency of Hemel Hempstead County Constituency, **Dacorum Borough Council** will provide the Acting Returning Officer

For the proposed new UK parliamentary constituency of South West Hertfordshire County Constituency, **Three Rivers District Council** will provide the Acting Returning Officer.

For the proposed new UK parliamentary constituency of Harpenden and Berkhamsted County Constituency, **St Albans City and District Council** will provide the Acting Returning Officer.

4 Consultation

All Dacorum Borough Council staff and electorate via the DBC website. The full review consultation was conducted by the Boundary Commission for England (BCE)

5 Financial and value for money implications:

The re-alignment of the parliamentary boundaries will not incur any costs other than back office resources.

6 Legal Implications

The Government must turn the recommendations of the BCE (and those of the equivalent Commissions for the other three parts of the UK) into an 'Order in Council' that implements the recommendations. The constituencies set out in the Order will then be implemented for the next General Election after the date on which the legislation is approved.

The Polling Place Order will be amended and agreed by Full Council.

7 Risk implications:

Electoral matters require continual review to ensure that the democratic process operates effectively. A failure to provide polling places within set boundaries would result in huge reputational damage.

8 Equalities, Community Impact and Human Rights:

There are no equalities or community impacts arising directly from this report.

9 Sustainability implications (including climate change, health and wellbeing, community safety)

There are no sustainability implications arising directly from this report.

10 Council infrastructure (including Health and Safety, HR/OD, assets and other resources)

There are no council infrastructure implications arising directly from this report.

11 Conclusions:

All new parliamentary boundaries will be updated by the Electoral Services team ahead of publishing the revised electoral register on 1 December 2023.

A revised Polling Place Order will be approved by Full Council.

Harpenden and Berkhamsted CC 71,635

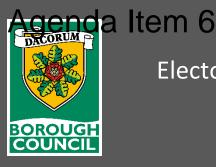
Ward	Local Authorities	Electorate
Aldbury and Wigginton	Dacorum	1,910
Ashridge	Dacorum	2,177
Berkhamsted Castle	Dacorum	4,655
Berkhamsted East	Dacorum	4,718
Berkhamsted West	Dacorum	4,766
Northchurch	Dacorum	2,266
Tring Central	Dacorum	3,965
Tring East	Dacorum	2,337
Tring West and Rural	Dacorum	4,299
Watling	Dacorum	4,406
Harpenden East	St Albans	5,517
Harpenden North	St Albans	5,660
Harpenden South	St Albans	5,437
Harpenden West	St Albans	5,983
Redbourn	St Albans	4,846
Sandridge	St Albans	3,734
Wheathampstead	St Albans	4,959

Hemel Hempstead CC 70,496

Ward	Local Authorities	Electorate
Adeyfield East	Dacorum	3,907
Adeyfield West	Dacorum	4,110
Apsley and Corner Hall	Dacorum	6,886
Bennetts End	Dacorum	4,353
Bovingdon, Flaunden and Chipperfield	Dacorum	6,596
Boxmoor	Dacorum	6,691
Chaulden and Warners End	Dacorum	6,566
Gadebridge	Dacorum	4,020
Grovehill	Dacorum	5,269
Hemel Hempstead Town	Dacorum	4,296
Highfield	Dacorum	3,746
Leverstock Green	Dacorum	7,032
Nash Mills	Dacorum	2,759
Woodhall Farm	Dacorum	4,265

South West Hertfordshire CC 71,552

Ward	Local Authorities	Electorate
Kings Langley	Dacorum	4,052
Abbots Langley & Bedmond	Three Rivers	4,973
Carpenders Park	Three Rivers	5,056
Chorleywood North & Sarratt	Three Rivers	5,841
Chorleywood South & Maple Cross	Three Rivers	5,793
Dickinsons	Three Rivers	5,103
Durrants	Three Rivers	5,041
Gade Valley	Three Rivers	5,058
Leavesden	Three Rivers	5,708
Moor Park & Eastbury	Three Rivers	4,613
Oxhey Hall & Hayling	Three Rivers	4,972
Penn & Mill End	Three Rivers	5,129
Rickmansworth Town	Three Rivers	5,553
South Oxhey	Three Rivers	4,660



Electoral Review Committee



Report for:	Electoral Review Committee
Title of report:	Polling District & Polling Place Review
Date:	31 October 2023
Report on behalf of:	Councillor Symington, Portfolio Holder for Corporate & Commercial Services
Part:	1
If Part II, reason:	n/a
Appendices:	n/a
Background papers:	n/a
Glossary of	
acronyms and any	
other abbreviations	
used in this report:	

Report Author / Responsible Officer

Mark Brookes, Assistant Director (Legal & Democratic Services)

Michelle Anderson, Electoral Services Manager

 \bowtie

Mark.brookes@dacorum.gov.uk / 01442 228236 (ext. 2236)

Michelle.anderson@dacorum.gov.uk / 01442 2282230 (ext. 2230)

Corporate Priorities	Building strong and vibrant communities	
	Ensuring efficient, effective and modern service delivery	
Wards affected	All of Dacorum	
Purpose of the report:	1. To note the outcome of the Polling District & Polling	
	Place review and the consultation responses.	
Recommendation (s) to the decision maker (s):	 That the following polling district amendments are implemented: 	

Period for post policy/project review:	amended Polling District & Polling Place Order Every 5 years
	5. That Council note the outcome of the Polling District& Polling Place Review 2023 and approve the
	4. That a new polling place is created at the Hemel Hempstead Methodist Church to accommodate the AGBA Boxmoor Polling District
	3. That the polling station in Chipperfield is relocated to the Village hall
	 That the Polling District boundary for ALB is slightly amended to accommodate the whole of Woodfield Road in Leverstock Green
	 Polling District BAB (Nash Mills Ward) to move to Polling District BAA (Nash Mills Ward) Nash House to move from polling district AFAA (Apsley and Corner Hall ward) to move to Polling district BA (Nash Mills Ward)

1 Introduction/Background:

Under the Representation of the People Act 1983, the council has a duty to divide its area into polling districts and to designate a polling place for each district.

The following definitions may be helpful when reading the report.

- "Polling districts" are geographical electoral areas into which wards and constituencies may be subdivided.
- "Polling places" are the buildings or areas designated by the council where electors in a polling district go to vote in person.
- "Polling stations" are the number of issuing desks in the building or area that is the designated polling place.

The Electoral Administration Act 2006, as amended, introduced a duty on all local authorities in Great Britain to review their polling districts and polling places at least once every five years.

The intention of the legislation was reviews would be completed by the January before a UK parliamentary general election. However, since the repeal of the Fixed Term Parliaments Act 2011, there is no longer any certainty as to when the next general election will be.

The Dissolution and Calling of Parliament Act 2022 means:

- the UK Parliament can be dissolved by the King on request of the Prime Minister, at any time within the 5 years of the life of the Parliament
- the next general election must take place before Tuesday 28 January 2025, but it could happen at any point before then

These issues mean it is important that the polling district and places review is carried out as early as possible, so that Dacorum Borough Council has agreed polling districts and places to be used for the next parliamentary election [as well as the scheduled Police and Crime Commissioner elections in May 2024] and has a polling scheme in place which reflects the new constituencies.

- 2 Consultation responses
- Ward Councillors

'Thank you for your e mail. The proposal seems very sensible, I think this change should be supported.'

County Councillor

'The number of people voting in person has been declining for years and the introduction of ID reqs will probably drive more to postal votes.

The small hall has been the venue for decades now and whilst I agree with the suggested points (and well made) the Small Hall Youth Club is right next to the school, is a decent size and does have a kitchen.

I have never received a complaint about it being too small!

As a consideration to the play group who are the regular weekday user and it's an all-day use, I wander if switching to the village Hall would be less disruptive to parents and the nursery provision. The points about access are true although a one way system is achievable as it has two doors!

I think it is finely balanced and would be happy to support the suggestion, if that is the consensus view. It should also be born in mind that the village hall will also have to stop all its activities as well.'

> Nash Mills Parish Council

'NMPC discussed the review last night and determined that they had no comments to add as our venue remains unchanged'.

Boxmoor Ward Councillors

It's much sensible then voters going to Warners end. Thank you for bringing this change.

Thank you for asking us. I have no issue with this proposal which seems sensible and saves money

It is unfortunate that a site cannot be found in the southern part of the ward to spread the accessibility more evenly. Last time this was looked into, there was talk of using the Catholic Church hall. Did that idea come to nothing? If there is no alternative, then I suppose the methodist church is the best alternative. *(the question raised here has been responded to)*

Electoral Services

The Electoral Services team have looked through the register and have identified the following anomalies which if moved, will tidy up the electoral register and streamline the registers required for polling day. This will have no effect on the electors as they will remain in their existing wards

• 26 Properties in Chambersbury Lane and 4 Properties in Silverthorn Drive in Polling District BAB (Nash Mills Ward) to move to Polling District BAA (Nash Mills Ward)

Polling District BAB is a small polling district of 30 properties, the properties can be combined with Polling District BAA as both are within the same ward. As a result polling district BAB can be deleted.

• Flats 1-11 Nash House Polling district AFAA (Apsley and Corner Hall ward) to move to Polling district BA (Nash Mills Ward)

Flats 1-11 Nash House were incorrectly addressed by Royal Mail. They were given the street name of Dickinson Quay which is in the AFAA polling district Apsley and Corner Hall ward, when the property clearly sits in the BA (Nash Mills) polling district. The Address Management team undertook a site visit with a member of the Electoral Services team and liaised with the property developer and Royal Mail and have changed the street name to Dickinson Square and the properties have been moved to the correct Nash Mills polling district.

3 Moving a Polling District boundary

Three roads across the Nash Mills and Leverstock Green Wards are subject to a boundary line running straight through the middle of them (shown in blue below). This has resulted in half of the road being in the Leverstock Green ward and the other half in the Nash Mills ward.

It is therefore suggested that the boundary line is moved from the centre of the streets to behind the row of houses (shown in red below), which runs along Bunkers Park:



By moving the boundary line (shown above in blue), the following properties would be moved from polling district BA (Nash Mills) to ALB (Leverstock Green), to join the rest of the street:

Woodfield Drive		Woodfield Gardens		Bedmond Road	
Properties	Electorate	Properties	Electorate	Properties	Electorate
1	3	1	2	52	1
3	2	2	2	54	4
5	1	3	1		
7	1	4	1		
9	4	5	1		
11	2	6	1		
15	2	7	3		
2	0	15	3		
4	2				
6	2				
10	19	8	14	2	5

Totals:20 Properties38 ElectorsFigures as at:27.9.23

4 Changing a polling station in Chipperfield.

The current polling station used in Chipperfield is the Chipperfield Youth Club.

The current venue is a nursery during the day, which is a small venue with a single door in and out and a very small kitchen area. There is no immediate parking by the youth club, and electors need to park across the road.

Therefore it has been suggested that we use Chipperfield Village Hall, which is located next door to the Youth Club. The benefits of this change would include:

- The entrance is flat with 2 double doors therefore highly accessible Page 11

- There is parking outside the door for approximately 5 cars with cones available to mark disabled parking spaces and safe parking for the staff
- There is a vestibule which is very large, has seating and large public toilets this could be a space for tellers that would not interrupt the entrance to the polling station and would be great in inclement weather
- The large hall gives space for the polling staff to set up the area with plenty of space for wheelchairs and buggies
- There is a separate kitchen and toilets that can be set up for staff use only
- There are several sets of double doors leading from the main hall should a one-way system need to be put in place
- Along with the 5 parking spaces immediately outside there is also additional parking very close-by which is nearer than parking across the road
- It has been reported that the village hall is under-used by the community, this would be a great way of showcasing the building to local residents
- Using the village hall would mean that there would be no need to disrupt the nursery day, by having to close due to an election.

Ward Councillors, the relevant County Councillor and the Parish Council have been consulted on this. Any responses received are listed above.

5 Create a new polling place in Boxmoor Ward

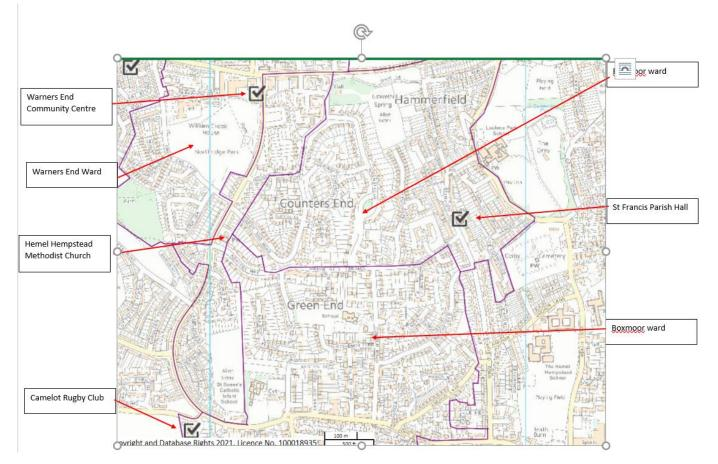
Many years ago an existing polling station was demolished to be rebuilt. Therefore the electors within polling district AGBA in Boxmoor, were temporarily relocated to a polling station in Warners End Community Centre (Chaulden & Warners End ward). This affects around 600 electors.

Best practice is to have electors from a polling district voting in a station located in the same ward and not crossing into a different ward.

Therefore the proposal is to create a new polling place at the Hemel Hempstead Methodist Church on Northridge Way (in the same location as the previously demolished polling station). The electors within polling district AGBA, Boxmoor would then be voting within their correct ward of Boxmoor.

The polling station they will be moving from, will continue to be a polling station for electors in the Chaulden & Warners End ward, however the cost of hire would reduce by around £440

The relevant Ward Councillors have been consulted on this. Any responses received are listed above.



6 Consultation

The Returning Officer; Assistant Director, Legal and Democratic Services, All councillors; Parish Councils, DBC Consultation website, DBC website

7 Financial and value for money implications:

The provision of Polling Stations for elections is reviewed on a regular basis and the funding is overseen by the Electoral Commission and the Elections Claims Unit.

8 Legal Implications

Under the Representation of the People Act 1983, the council has a duty to divide its area into polling districts and to designate a polling place for each district. This must be reviewed every five years.

9 Risk implications:

Electoral matters require continual review to ensure that the democratic process operates effectively. A failure to provide polling places would result in huge reputational damage.

10 Equalities, Community Impact and Human Rights:

There are no equalities or community impacts arising directly from this report. Polling stations have been fully assessed and are deemed fully accessible for all members of the public.

11 Sustainability implications (including climate change, health and wellbeing, community safety)

There are no sustainability implications arising directly from this report.

12 Council infrastructure (including Health and Safety, HR/OD, assets and other resources)

There are no council infrastructure implications arising directly from this report.

13 Conclusions:

After consideration, the above recommendations are deemed appropriate amendments to the councils Polling Districts and Polling places. A revised Polling Place Order will be approved by Full Council.



Electoral Review Committee



www.dacorum.gov.uk

Report for:	Electoral Review Committee
Title of report:	Polling Place Order
Date:	31 October 2023
Report on behalf of:	Councillor Symington, Portfolio Holder for Corporate & Commercial Services
Part:	1
If Part II, reason:	n/a
Appendices:	Appendix A – Polling Districts & Polling Places Order
Background papers:	n/a
Glossary of	
acronyms and any	
other abbreviations	
used in this report:	

Report Author / Responsible Officer

Mark Brookes, Assistant Director (Legal & Democratic Services)

Michelle Anderson, Electoral Services Manager

 \bowtie

Mark.brookes@dacorum.gov.uk / 01442 228236 (ext. 2236)

Michelle.anderson@dacorum.gov.uk / 01442 2282230 (ext. 2230)

Corporate Priorities	Building strong and vibrant communities	
	Ensuring efficient, effective and modern service delivery	
Wards affected	All of Dacorum	
Purpose of the report:	1.To note the updated Polling Districts & PollingPlaces Order to Full Council	
Recommendation (s) to the decision maker (s):	1. To recommend the updated Polling Districts & Polling Places Order to Full Council	
Period for post policy/project review:	n/a	

1 Introduction/Background:

Under the Representation of the People Act 1983, the council has a duty to divide its area into polling districts and to designate a polling place for each district.

The following definitions may be helpful when reading the report and Appendices.

- "Polling districts" are geographical electoral areas into which wards and constituencies may be subdivided.
- "Polling places" are the buildings or areas designated by the council where electors in a polling district go to vote in person.
- "Polling stations" are the number of issuing desks in the building or area that is the designated polling place.

The Electoral Administration Act 2006, as amended, introduced a duty on all local authorities in Great Britain to review their polling districts and polling places at least once every five years.

The intention of the legislation was reviews would be completed by the January before a UK parliamentary general election. However, since the repeal of the Fixed Term Parliaments Act 2011, there is no longer any certainty as to when the next general election will be.

The Dissolution and Calling of Parliament Act 2022 means:

- the UK Parliament can be dissolved by the King on request of the Prime Minister, at any time within the 5 years of the life of the Parliament
- the next general election must take place before Tuesday 28 January 2025, but it could happen at any point before then

These issues mean it is important that the polling district and places review is carried out as early as possible, so that Dacorum Borough Council has agreed polling districts and places to be used for the next parliamentary election [as well as the scheduled Police and Crime Commissioner elections in May 2024 and has a polling scheme in place which reflects the new constituencies.

2. Updated Polling Districts & Polling Places Order

Following the recent Polling District & Polling Place Review and further to the outcome of the Parliamentary Review, carried out by the Boundary Commission for England, the Polling Districts & Polling Places Order for Dacorum Borough Council requires updating.

3. Amendments made

A new parliamentary constituency created called Harpenden & Berkhamsted

The Hemel Hempstead and South West Herts constituencies to be amended as per recommendations from the Boundary Commission for England.

A new polling place is created at Chipperfield Village hall, to replace Chipperfield Youth Club.

A new Polling place is created at Hemel Hempstead Methodist Church, to allow electors in the AGBA (Boxmoor) polling district to vote within the correct warded area.

The boundary line of the Leverstock Green ward has been amended to include complete roads which had previously been split with the Nash mills Ward.

To tidy the electoral register in order to combine the following polling districts as set out in the Polling District & Polling Place review report:

- > Polling District BAB (Nash Mills Ward) to move to Polling District BAA (Nash Mills Ward)
- Flats 1-11 Nash House Polling district AFAA (Apsley and Corner Hall ward) to move to Polling district BA (Nash Mills Ward)
 Page 16

4 Consultation

The Returning Officer; Assistant Director, Legal and Democratic Services, All councillors; Parish Councils, DBC Consultation website, DBC website

5 Financial and value for money implications:

The provision of Polling Stations for elections is reviewed on a regular basis and the funding is overseen by the Electoral Commission and the Elections Claims Unit.

6 Legal Implications

Under the Representation of the People Act 1983, the council has a duty to divide its area into polling districts and to designate a polling place for each district. This must be reviewed every five years.

7 Risk implications:

Electoral matters require continual review to ensure that the democratic process operates effectively. A failure to provide polling places would result in huge reputational damage.

8 Equalities, Community Impact and Human Rights:

There are no equalities or community impacts arising directly from this report. Polling stations have been fully assessed and are deemed fully accessible for all members of the public.

9 Sustainability implications (including climate change, health and wellbeing, community safety)

There are no sustainability implications arising directly from this report.

10 Council infrastructure (including Health and Safety, HR/OD, assets and other resources)

There are no council infrastructure implications arising directly from this report.

11 Conclusions:

After consideration, the above recommendations are deemed appropriate amendments to the councils Polling Districts & Polling Places Order.

DACORUM BOROUGH COUNCIL

THE BOROUGH OF DACORUM (POLLING DISTRICTS AND POLLING PLACES) ORDER 2023

COMING INTO OPERATION – 1 December 2023

Claire Hamilton

Chief Executive

The Forum

Hemel Hempstead

Herts

HP1 1DN

DACORUM BOROUGH COUNCIL

REPRESENTATION OF THE PEOPLE ACT 1983

THE BOROUGH OF DACORUM (POLLING DISTRICTS AND POLLING PLACES) ORDER 2023

DACORUM BOROUGH COUNCIL in exercise of the powers conferred by the Representation of the People Act 1983, as amended, DO HEREBY ORDER as follows:

- This Order shall come into operation on the 1 December 2023 provided that for the purpose of all proceedings preliminary or relating to an election to be held on or after that day the said Order shall be deemed to have come into operation forthwith.
- 2. The Electoral Registration Officer shall be directed to make such rearrangements or alterations as may be necessary to the Register of Electors on account of the coming into operation of this Order.
- From and after coming into operation of this Order the Parliamentary Constituency of Hemel Hempstead and so much of that part of the South West Hertfordshire Constituency and Harpenden & Berkhamsted Constituency within the Borough of Dacorum shall be divided into polling districts specified in columns (1) and (2) of the Schedule annexed to this Order and more particularly described in Maps on the Dacorum Borough Website.
- 4. For each Polling District constituted by this Order there is hereby designated a Polling Place situated at or near the place specified in column (3) of the said Schedule.
- 5. As from coming into operation of this Order, the Borough of Dacorum (Polling Districts and Polling Places Order 2011) and any subsequent variation orders made to it shall be repealed.
- The Chief Executive of the said Council shall maintain on the Dacorum Borough Council website a copy of the Maps showing the boundaries of the Polling Districts and the situations of the Polling Places constituted and designated by this Order.
- 7. This Order shall be cited as "The Borough of Dacorum (Polling Districts and Polling Places) Order 2023".

The COMMON SEAL OF THE

DACORUM BOROUGH COUNCIL

was hereunto affixed this 1st

day of December 2023

in the presence of

AUTHORISED SIGNATORY

AUTHORISED SIGNATORY

Borough of Dacorum Polling Districts and Polling Places 2023

SCHEDULE OF POLLING DISTRICTS AND POLLING PLACES

1. HEMEL HEMPSTEAD CONSTITUENCY

(1)	(2)	(3)
Polling District Letters	Areas comprised in Polling Districts	Polling Place
AAA	Hemel Hempstead Town (part)	George Street Primary School
AAAA	Hemel Hempstead Town (part)	Highfield Hall, Bellgate
AABA	Hemel Hempstead Town (part)	Highfield Hall, Bellgate
AABB	Hemel Hempstead Town (part)	Carey Baptist Church, Marlowes
AAB	Hemel Hempstead Town (part)	Carey Baptist Church, Marlowes
ABA	Highfield Ward (part)	Highfield Hall, Bellgate
ABA	Highfield Ward (part)	Highfield Hall, Bellgate
ABB	Highfield Ward (part)	St Pauls Church Hall, Solway, Hemel Hempstead
AC	Adeyfield West Ward (part)	Communal Room, Old House Road
AC	Adeyfield West Ward (part)	Communal Room, Old House Road
ACA	Adeyfield West Ward (part)	Adeyfield Community Centre, Queen's Square
ADA	Adeyfield East Ward (part)	Hobletts Manor Junior School, Adeyfield Road
ADB	Adeyfield East Ward (part)	Adeyfield Community Centre, Queen's Square
AFA	Apsley and Corner Hall Ward (part)	Apsley Community Centre, London Road
AFAA	Apsley and Corner Hall Ward (part)	Apsley Community Centre, London Road
AFB	Apsley and Corner Hall Ward (part)	Two Waters Primary School, Highridge Road
AFC	Apsley and Corner Hall Ward (part)	Tudor Primary School, Redwood Drive
AFC	Apsley and Corner Hall Ward (part)	Tudor Primary School, Redwood Drive
AGA	Boxmoor Ward (part)	St Francis Parish Hall, Glenview Road
AGB	Boxmoor Ward (part)	Camelot RFC, Chaulden Lane
AGBA	Boxmoor Ward (part)	Hemel Hempstead Methodist Church

100		
AGC	Boxmoor Ward (part)	South Hill Centre
AHA	Chaulden and Warners End Ward (part)	Warners End Community Centr Stoneycroft
AHA	Chaulden and Warners End Ward (part)	Warners End Community Centr Stoneycroft
AHB	Chaulden and Warners End Ward (part)	Gt Sturgess Communal Hall, Gre Sturgess Road, HH
AHC	Chaulden and Warners End Ward (part)	Chaulden Community Centre, Long Chaulden
AJ	Gadebridge Ward	Gadebridge Community Centre Rossgate, Galley Hill
AJ	Gadebridge Ward	Gadebridge Community Centre Rossgate, Galley Hill
ALA	Leverstock Green Ward (part)	Parish Hall, Ritcroft Street, Hem Hempstead
ALB	Leverstock Green Ward (part)	Leverstock Green Village Hall, Village Centre
ALB	Leverstock Green Ward (part)	Leverstock Green Village Hall, Village Centre
ALC	Leverstock Green Ward (part)	Hobbs Hill Wood Primary Schoo Peascroft Road
ALCA	Leverstock Green Ward (part)	Hobbs Hill Wood Primary Schoo Peascroft Road
AMA	Woodhall Farm Ward (part)	Woodhall Farm Community Centre, Datchet Close
AMB	Woodhall Farm Ward (part)	Brockswood Primary School, Shenley Road
AMB	Woodhall Farm Ward (part)	Brockswood Primary School, Shenley Road
ΑΡΑ	Grovehill Ward (part)	Grove Hill Community Centre, Henry Wells Square
ΑΡΑ	Grovehill Ward (part)	Grove Hill Community Centre, Henry Wells Square
ΑΡΑΑ	Grovehill Ward (part)	Grove Hill Community Centre, Henry Wells Square
APB	Grovehill Ward (part)	St Thomas Indian Orthodox Church, St Agnells Lane, Heme Hempstead
AQA	Bennetts End Ward (part)	Bennetts End Community Cent
AQB	Bennetts End Ward (part)	Belswains JM School, Barnfield
AQC	Bennetts End Ward (part)	Belmont Baptist Church Hall, Belmont Road

BA	Nash Mills Ward (part)	Nash Mills Village Hall, 4 Lower Road
BA	Nash Mills Ward (part)	Nash Mills Village Hall, 4 Lower Road
BAA	Nash Mills Ward (part)	Nash Mills Village Hall, 4 Lower Road
LA	Bovingdon , Flaunden and Chipperfield Ward (part) (Bovingdon Parish)	The Memorial Hall, High Street, Bovingdon
LA	Bovingdon , Flaunden and Chipperfield Ward (part) (Bovingdon Parish)	The Memorial Hall, High Street, Bovingdon
LB	Bovingdon , Flaunden and Chipperfield Ward (part) (Flaunden Parish)	The Village Hall, Flaunden
LC	Bovingdon , Flaunden and Chipperfield Ward (part) (Chipperfield Parish)	Chipperfield Village Hall, The Common
LD	Bovingdon, Flaunden and Chipperfield Ward (part)	Bourne End Village Hall
LE	Bovingdon, Flaunden and Chipperfield Ward (part)	The Boxmoor Trust Centre

2. HARPENDEN AND BERKHAMSTED CONSTITUENCY

on Ward (Aldbury Ward) on Ward (Aldbury Ward) ginton Ward Parish)	Aldbury Memorial Hall The Iron Room, Tring Station St Bartholomews Church Hall
ginton Ward	
•	St Bartholomews Church Hall
(Little Gaddesden n)	The Sports Pavilion, Little Gaddesden
(Nettleden with Parish)	Potten End Village Hall
t Ward (part) West Ward (part)	Lagley Hall, Douglas Gardens
t Ward (part) Nest Ward (part)	All Saints' Church Hall, Shrublands Road
st Ward (part) West Ward (part)	All Saints' Church Hall, Shrublands Road
le Ward (part) astle Ward (part)	Bridgewater Middle School, Bridle Way
le Ward (nart)	Berkhamsted Lawn Tennis and Squash Rackets Club, Lower Kings Road, Berkhamsted
	Castle Ward (part) le Ward (part) Castle Ward (part)

Berkhamsted Castle Ward (part) Berkhamsted Parish Castle Ward (part)	Court House, Church Lane
Berkhamsted East Ward (part) Berkhamsted Parish East Ward (part)	Evangelical Free Church Hall, Kings Road
Berkhamsted East Ward (part) Berkhamsted Parish East Ward (part)	Swing Gate First School, Swing Gate Lane
Northchurch Ward (Northchurch Parish)	Northchurch Social Centre, Bell Lane
Tring East Ward (Tring Parish Dunsley Ward)	Tring Scout Hall, Adjacent to 35 Grove Road, Tring
Tring Central Ward (part) (Tring Parish Bunstrux Ward – part)	Nora Grace Hall, Faversham Close, Tring
Tring Central Ward (part) (Tring Parish Bunstrux Ward – part)	Tring Community Centre, Silk Mill Way
Tring Central Ward (part) (Tring Parish Bunstrux Ward – part)	New Mill Baptist Church, New Road, New Mill
Tring West and Rural Ward (part) (Tring Parish Miswell Ward – part)	Goldfield Infants School, Christchurch Road
Tring West and Rural Ward (part) (Tring Parish Miswell Ward – part)	Roman Catholic Church Hall, Langdon Street
Tring West and Rural Ward (part) (Tring Rural Parish – part)	Long Marston Victory Hall
Tring West and Rural Ward (part) (Tring Rural Parish – part)	Wilstone Village Hall
Watling Ward (Flamstead Parish)	The Methodist Church Hall, Trowley Hill Road
Watling Ward (Markyate Parish)	Markyate Village Hall, Cavendish Road
Watling Ward (Markyate Parish)	Markyate Village Hall, Cavendish Road
Watling Ward (Great Gaddesden Parish – Part)	Great Gaddesden Parish Hall
Watling Ward (Great Gaddesden Parish – Part)	Gaddesden Row Community Hall
	Berkhamsted Parish Castle Ward (part)Berkhamsted East Ward (part)Berkhamsted Parish East Ward (part)Berkhamsted Parish East Ward (part)Berkhamsted Parish East Ward (part)Northchurch Ward (Northchurch Parish)Tring East Ward (Tring Parish Dunsley Ward)Tring Central Ward (part) (Tring Parish Bunstrux Ward – part)Tring Central Ward (part) (Tring Parish Bunstrux Ward – part)Tring Central Ward (part) (Tring Parish Bunstrux Ward – part)Tring West and Rural Ward (part) (Tring Parish Miswell Ward – part)Tring West and Rural Ward (part) (Tring Parish Miswell Ward – part)Tring West and Rural Ward (part) (Tring Rural Parish – part)Tring West and Rural Ward (part) (Tring Rural Parish – part)Watling Ward (Flamstead Parish)Watling Ward (Markyate Parish)Watling Ward (Great Gaddesden Parish – Part)Watling Ward (Great Gaddesden Parish – Part)Watling Ward (Great Gaddesden Parish)

3. SOUTH WEST HERTS CONSTITUENCY

(1)	(2)	(3)
Polling	Areas comprised in Polling Districts and	Polling Place
District	Reference	
Letters		

PA	Kings Langley Ward (Kings Langley Parish North Ward)	The Community Centre, Rucklers Lane
PB	Kings Langley Ward (Kings Langley Parish South Ward)	All Saints Church Hall, Church Lane
PB	Kings Langley Ward (Kings Langley Parish South Ward)	All Saints Church Hall, Church Lane
PC	Kings Langley Ward (Kings Langley Parish Central Ward)	Methodist Church Hall, Hempstead Road